


Ali Blodorn, Ph.D.

alison@naparcd.org, 707-690-3115







## What Forest Management Means

Goals & objectives

Future needs & uses

Ongoing maintenance

Sustainable, healthy forests


## Forest Management Practices




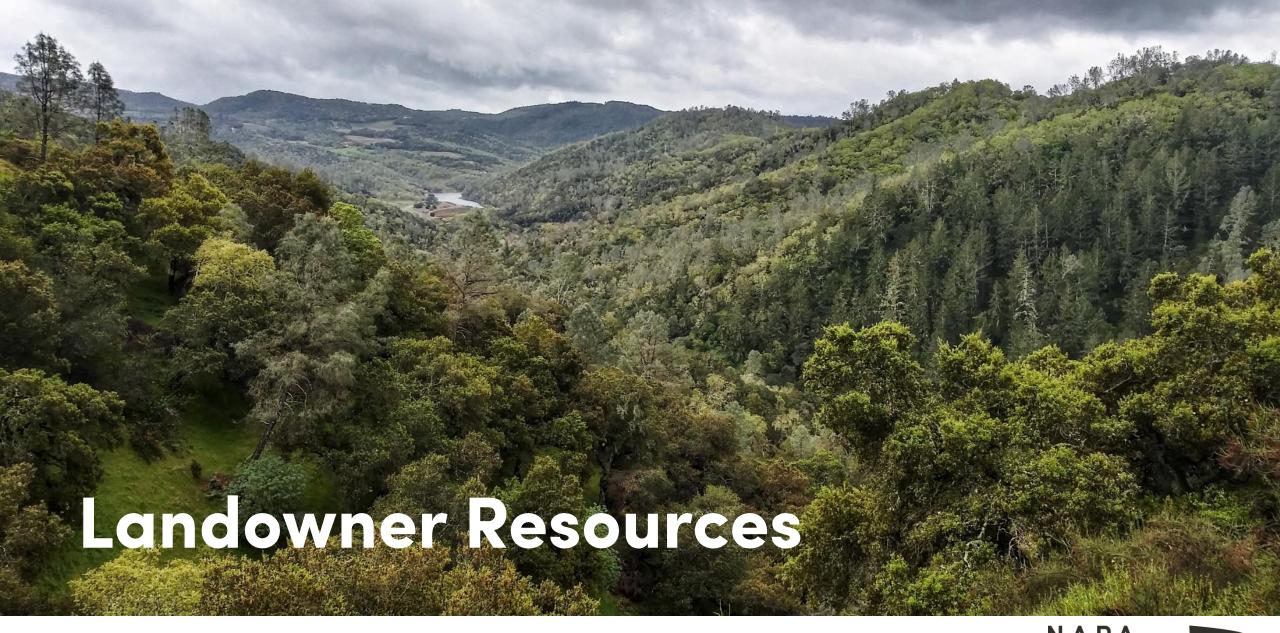
## Forest Management Practices



## Forest Management Practices



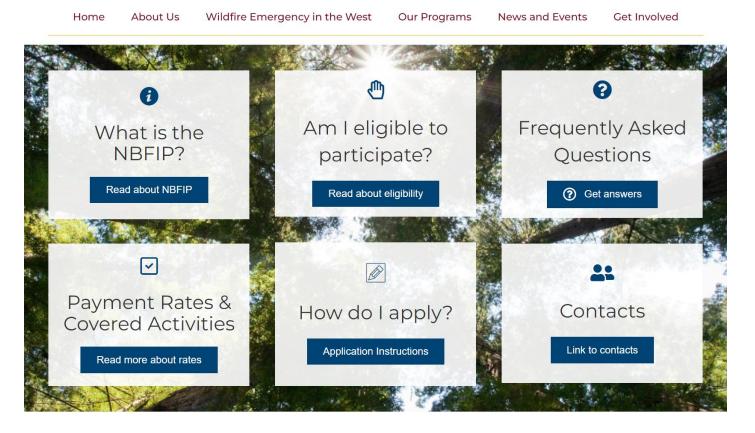






## North Bay Forest Improvement Program







Next Application Period Opens Early August 2022

https://afterthefireusa.org/nbfip

# Natural Resources Conservation Service Financial Assistance Programs

- Environmental Quality Incentives Program (EQIP) provides financial incentives and technical assistance for landowners to implement conservation practices that address natural resource concerns
- Applications accepted on a rolling basis; funding selections typically between March and August







Evelyn Denzin - District Conservationist Evelyn.Denzin@usda.gov

Erika Valek – Soil Conservationist

Erika.Valek@usda.gov

# Fire Safe Councils & Community Wildfire Protection Plans

### Napa County Community Wildfire Protection Plan

Planning for a fire-safe Napa County

Q Search for documents and data here...



#### Napa County CWPP Projects (2020 and 2022)

A dashboard summarizing projects identified in the CWPP in both 2020 and 2022 by project type and proponent.



NAPAFIREWISE

NAPA Co CWPP on Hub

PROTECTION PLAN

The Napa County Community Wildfire Protection Plan (CWPP) for distribution on the NCCWPP Hub Site (2021-04-07).



#### Priority Projects

A story map showcasing the county-wide priority project identified in the 2020/2021 Napa County Community Wildfire Protection Plan (CWPP).



Action Plan 4-28-2021

This Excel sheet contains the projects and actionable items identified in the Napa County CWPP (2020/2021). This list will be updated periodically by the Napa Communities Firewise...



Napa County CWPP Projects

Formerly the 'Stakeholder Input Map', this is now the Napa County CWPP Projects map containing many of the map layers used in the CWPP risk assessment as well as the...



Community Base Map

A series of maps constituting the Napa County 2020 CWPP
Base Map.



Wildfire Hazard in Napa County

Wildfire hazard derived from predicted fire behavior, potential ignition sources, wildfire suppression response, and owner intervention measures for Napa County.



Fire Safe Council Fire Hazard Reduction Projects

A story map showcasing and cataloguing the fire safety and fuel reduction projects in Napa County by fire safe council. Compiled for the Napa Communities Firewise Foundation...



## Forest Stewardship Workshop Series

- Lake County: June 30<sup>th</sup> Aug 25<sup>th</sup>
- Amador-Calaveras Counties: Aug 24<sup>th</sup> Oct 19<sup>th</sup>
- Butte-Yuba Counties: Oct Dec
- Napa County: early 2023

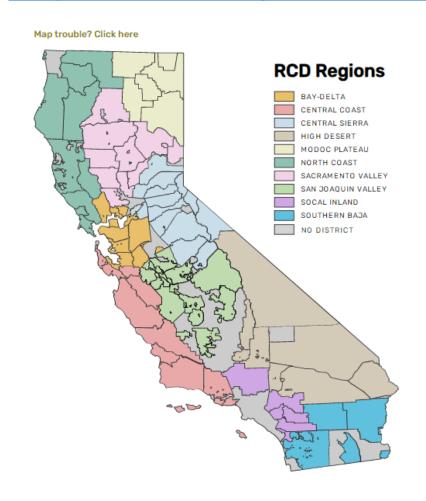
http://ucanr.edu/forestryworkshops/





### Find Your Local RCD & NRCS Contacts

RCD: <a href="https://carcd.org/rcds/find/">https://carcd.org/rcds/find/</a>



### **NRCS**:

https://www.nrcs.usda.gov/wps/p
ortal/nrcs/main/ca/contact/local/



United States Department of Agriculture
Natural Resources Conservation Service



## Thank You!

Ali Blodorn, Ph.D.

Principal Program Manager, Forestry alison@naparcd.org

707-690-3115

